

Planning Committee Meeting

07 February 2023





22/00869/REMMAJ

Land South Of Parr Lane, Eccleston

Reserved matters application detailing access, appearance, landscaping, layout and scale for the erection of 34 dwellings pursuant to outline planning permission ref: 20/01193/OUTMAJ (Up to 34 dwellings and associated infrastructure) Appeal ref: APP/D2320/W/21/3284702

Location plan



Aerial photo



Proposed site plan





FRONT ELEVATION



SIDE ELEVATION





SIDE ELEVATION

REAR ELEVATION



FRONT ELEVATION

SIDE ELEVATION

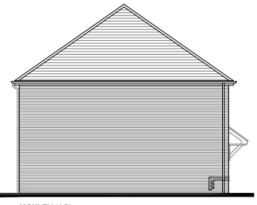




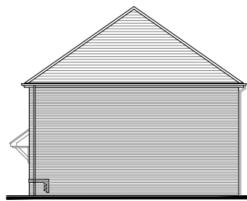
SIDE ELEVATION

REAR ELEVATION





MOXLEY (AS) SIDE ELEVATION



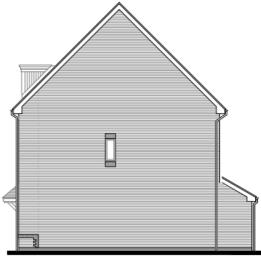
MOWSLEY (OPP) REAR ELEVATION MOXLEY (OPP)

MOXLEY (OPP)

MOWSLEY (AS)

MOXSLEY (OPP) SIDE ELEVATION





SIDE ELEVATION



SIDE ELEVATION

Site photo



Site photo



Parr Lane towards site



Views toward site entrance at Sandringham Road



View towards pedestrian access from Richmond Road

